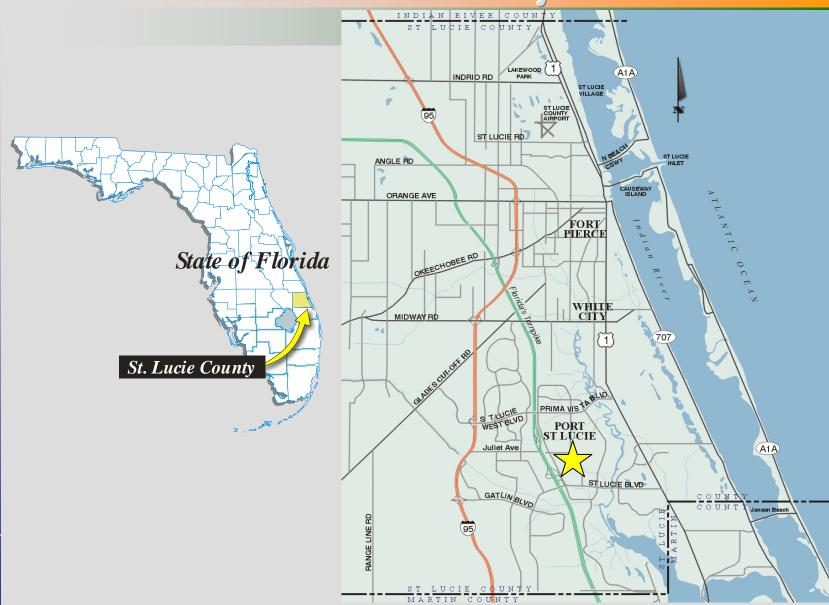
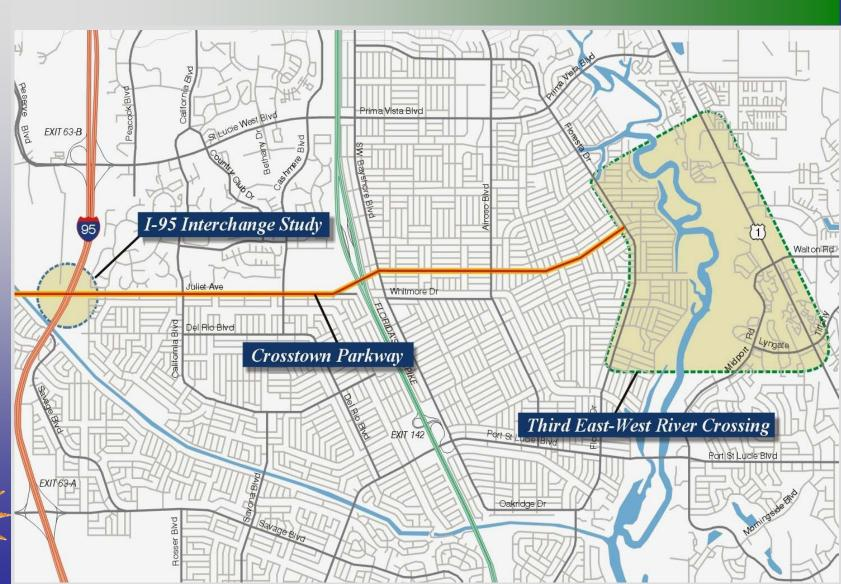


Project Location



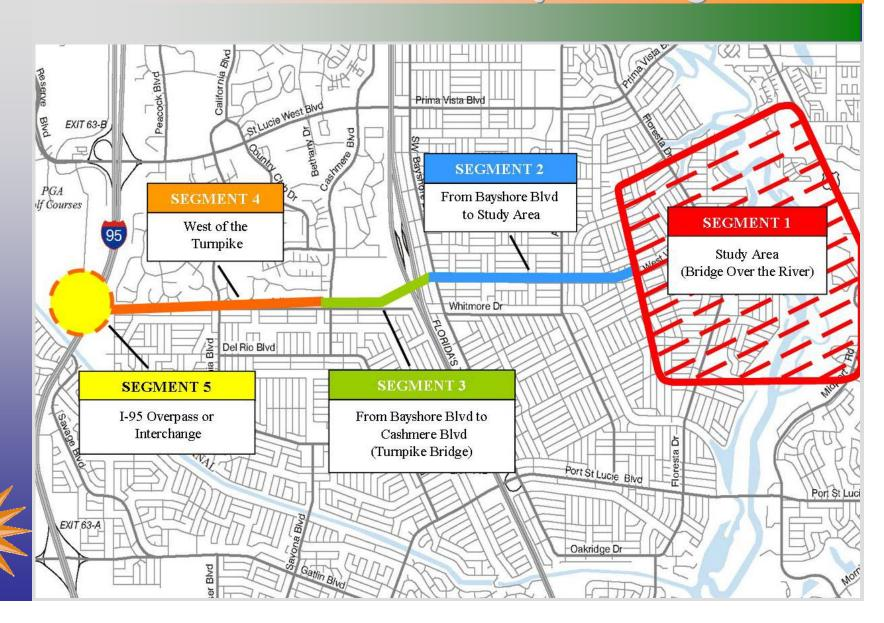


Projects Map



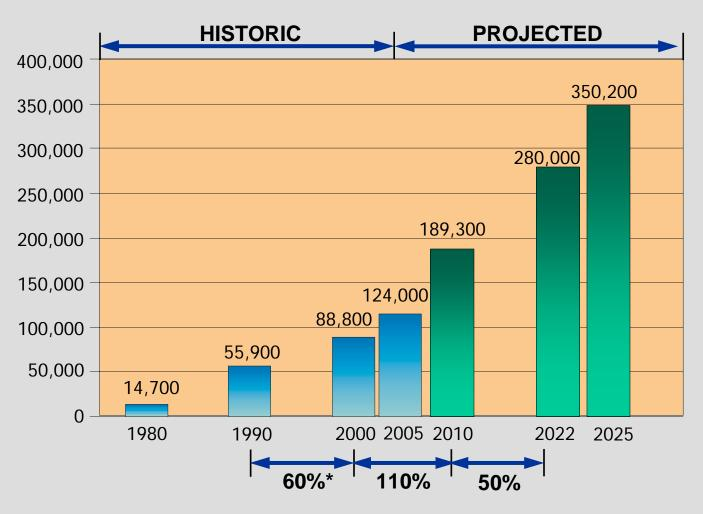


Project Segments



Historical/Projected Growth

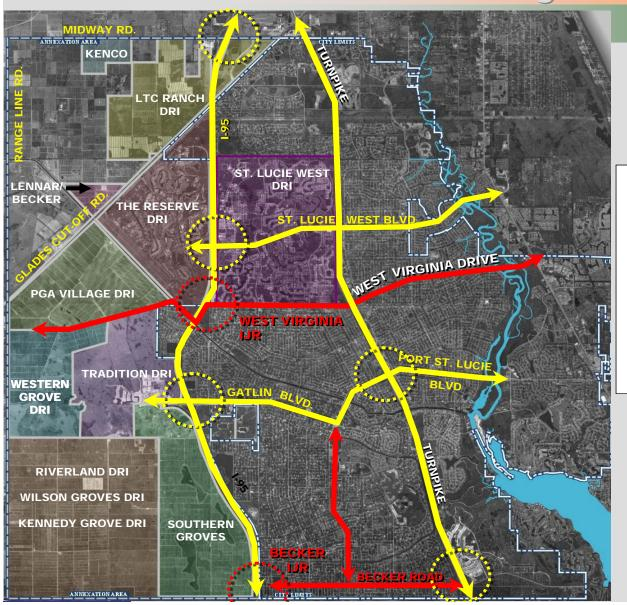
City of Port St. Lucie Population

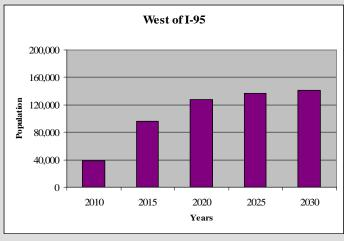




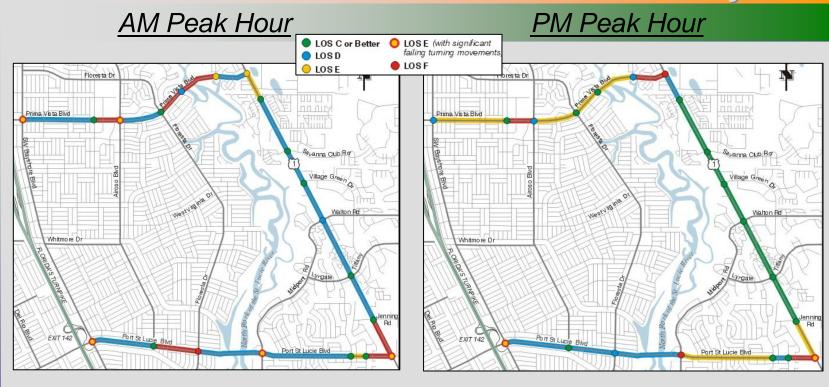


Approved/Proposed Developments of Regional Impacts (DRIs)





Year 2003 Arterial Analysis

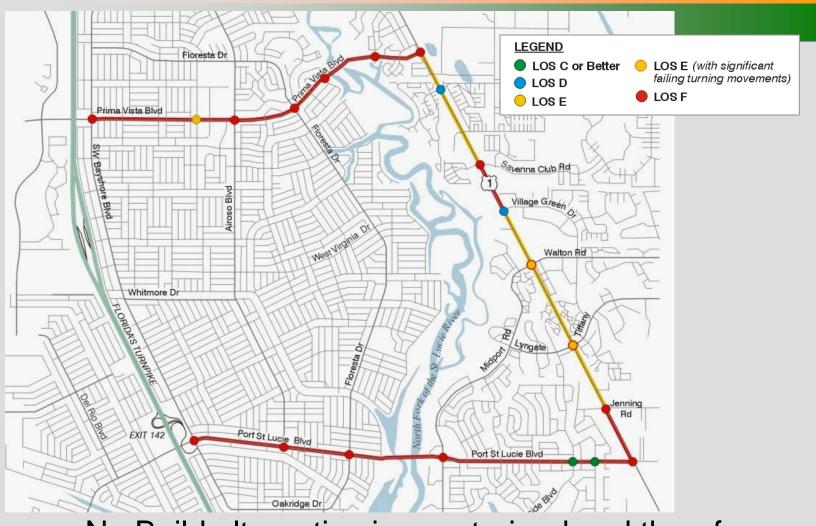


- Significant congestion and delays at critical segments.
- The potential for traffic redistribution to less congested roadways is limited.



No Build

2024 Peak Hour Arterial Analysis





 No Build alternative is constrained and therefore the actual demand is greater than shown.

No Build

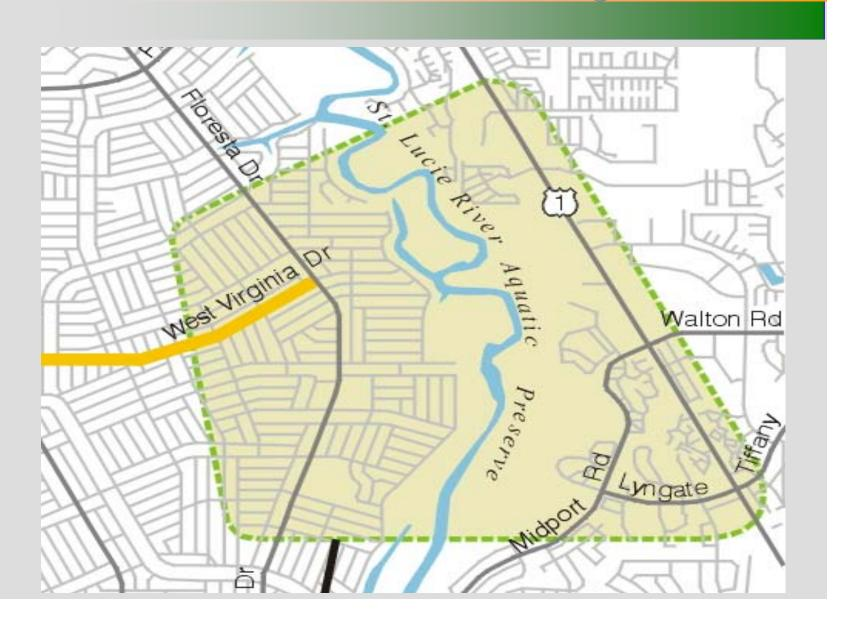
2034 Peak Hour Arterial Analysis





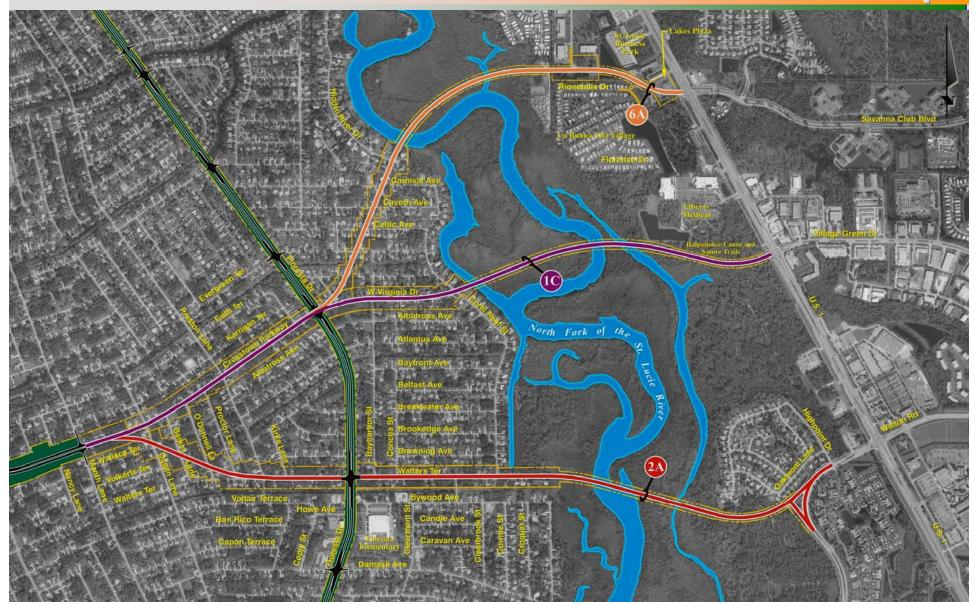
 No Build alternative is constrained and therefore the actual demand is greater than shown.

River Crossing Location





DEIS Alternatives Map



Target Schedule

| | Studies & Design | Construction |
|-----------|---------------------|-------------------------|
| Segment 3 | | Marah 2000 |
| | Complete | March 2006 – March 2008 |
| Segment 2 | Dec 2005 – Oct 2006 | Jan 2007 – Jan 2009 |
| Segment 4 | Dec 2005 – Oct 2006 | Jan 2007 – Jan 2009 |
| Segment 5 | Dec 2005 – Oct 2006 | Jan 2007 – Jan 2009 |
| Segment 1 | Feb 2003 - Ongoing | (Unknown) |
| | | |

